



National Marine Fisheries Service - Pacific Islands Region

WESTERN PACIFIC (Mariana Islands)

DAILY BOTTOMFISH FISHING LOG

Name of Vessel	
Permit Number	
Logbook page # series	_

Paperwork Reduction Act Information:

Public reporting burden for this collection is estimated to average 30 minutes per response, including the time for reviewing instructions, searching existing data sources, gathering and maintaining the data needed, and completing and reviewing the collection of information. Send comments regarding this burden estimate or any other aspect of this collection of information, including suggestions for reducing this burden, to Regional Administrator, Pacific Islands Region, NMFS, 1601 Kapiolani Blvd., Suite 1110, Honolulu, HI 96814.

This information is being collected to provide information needed by NMFS to regulate and monitor bottomfish management unit species under the Fishery Management Plan (FMP) for Bottomfish in the Western Pacific Region and to evaluate the effectiveness of management by assessing the status of stocks and the status of the fisheries. The information will provide a basis for determining whether changes in management are needed to sustain the productivity of the stocks or to respond to interactions between fishing vessels and protected species and to address economic problems in the fishery. The information is also used to provide a basis for evaluating the magnitude and distribution of impacts resulting from changes to the regulations. Responses to the collection are required under 50 CFR 665.14. Propriety data provided concerning the vessel and/or business of the respondents are handled as confidential under the Magnuson-Stevens Fishery Conservation and Management Act (Sec. 402(b)). Notwithstanding any other provision of the law, no person is required to respond to, nor shall any person be subject to a penalty for failure to comply with, a collection of information subject to the requirements of the Paperwork Reduction Act, unless that collection of information displays a currently valid OMB Control Number.

INSTRUCTIONS FOR WESTERN PACIFIC (Mariana Islands) DAILY BOTTOMFISH FISHING LOGBOOK

Enter name of vessel. VESSEL:

PERMIT NUMBER: Enter Federal Bottomfish fishing permit number.

DATE OF DEPARTURE

Enter date vessel left port. Enter port of departure. FROM PORT/PORT:

DATE OF RETURN TO

Enter date vessel returned to port. Enter port of return. PORT/PORT:

OBSERVER ON BOARD: Check (\checkmark) if observer is on board for this trip.

> Enter date (month/day/year) of fishing. **FISHING DATE:**

NUM. OF LINES: Enter number of fishing lines/line haulers.

Enter typical number of hooks on each fishing line/rig. **NUM. of HOOKS/LINE:**

Enter name of fishing area/bank. FISHING AREA/BANK:

FISHING LOCATION: Enter latitude and longitude of the fishing area/bank. Use degree ° and

minute '; circle N for north or S for south latitude; circle W for west or E for

east longitude, as appropriate.

Enter the total number of hours spent bottomfishing on this day. **HOURS FISHED:**

Enter time (using 24 hour clock - Local Time) of start of fishing. **BEGIN TIME:**

END TIME: Enter time (using 24 hour clock - Local Time) of end of fishing.

ANCHOR/DRIFT: Circle the major type of bottomfishing activity whether anchored or drifting.

FISHING DEPTH RANGE Enter the depth of fishing in fathoms. If the depth varies while using a drift

> method of fishing then the range of depths fished should be entered. (fathom):

WIND SPEED(knots) Enter the estimated wind speed in knots. Enter the estimated wind direction-

E, NE, N, NW, W, SW, S, SE. /DIRECTION:

WAVE HEIGHT (feet): Enter the estimated wave height in feet.

> Enter the estimated current speed in knots. Enter the estimated current **CURRENT**

direction- E, NE, N, NW, W, SW, S, SE. **SPEED(knots)/DIRECTION:**

> **BAIT TYPES:** Enter the type(s) of bait used.

Circle 'Yes' if chum was used and 'No' if chum was not used. **CHUM USED:**

Enter total Pounds Kept, Number Kept, and Number Released (dead/alive)

BOTTOMFISH SPECIES by species for all fish caught. For species not listed, write the species name **CATCH INFORMATION:**

in one of the "OTHER (specify)" boxes and fill in the required information.

Additional information must be filled in when using a gear type other than

bottomfish gear. Enter date of fishing, specify type of gear used, number of INFORMATION ON OTHER lines/gear, fishing area/bank, fishing location, hours fished, begin time, and **FISHING METHODS:** end time. Catch should be listed in the "CATCH FROM OTHER METHODS

USED" section of the logbook page. Catch information instructions are

identical to those required for the bottomfish species (see above).

PROTECTED SPECIES: Enter the numbers of protected species released uninjured, injured, or dead.

VESSEL CAPTAIN/ Print and sign name of the captain/operator. Enter date (month/day/year)

when the log sheet was completed by the vessel captain/operator. **OPERATOR/DATE:**

The Vessel Captain must record ALL catch and effort information in the logbook within 24 hours of completing the daily fishing activities.

The Vessel Captain must submit all completed daily logsheets and the accompanying Trip Sales Report (vessels over 40 feet) to NMFS within 72 hours of returning to port.


Please submit form to: NMFS. Pacific Islands Fisheries Science Center

> 2570 Dole Street, ATTN: FMSD Honolulu, Hawaii 96822-2396

> > For further information, call: Phone: (808) 983-5326

COMMONLY CAUGHT MARIANA ISLAND BOTTOMFISH SPECIES (Some Chamorro and Carolinian names in parentheses)

Snappers (Buninas, Moos)



ONAGA (Buninas agaga, Taighulupegh) Etelis coruscans

EHU (Buninas)

Etelis carbunculus



LEHI (Buninas, Marõõbw) Aphareus rutilans

OPAKAPAKA (Buninas)

Pristipomoides filamentosus



YELLOWEYE OPAKAPAKA (Buninas)

Pristipomoides flavipinnis



KALEKALE (Buninas)

Pristipomoides sieboldii



ELLOWTAIL KALEKALE (Buninas)

Pristipomoides auricilla





BLUELINE GINDAI (Buninas)

Pristipomoides argyrogrammicus



UKU (Gogunafon, Aiwe) Aprion virescens



TA'APE BLUELINE SNAPPER (Funai, Sas)

Lutjanus kasmira



RED SNAPPER (Tagafi, Moos) Lutjanus bohar

Other Species



DOGTOOTH TUNA (White tuna, Ayúúl) Gymnosarda unicolor

RAINBOW RUNNER (Buri, Liyaw Malúgh) Elagatis bipinnulata

Groupers (Gadao, Ali)



BLACKTIP GROUPER (Meteil)

Epinephelus fasciatus

EIGHTBANDED GROUPER (Gadao, Sayaw)

Epinephelus octofasciatus

LUNARTAIL GROUPER (Bueli, Bwele) Variola louti

TOMATO GROUPER (Ighi schap)

Cephalopholis sonnerati





Emperors (Mafuti, Lililok, Weyów)



REDGILL EMPEROR (Mafuti, Weyów)

Lethrinus rubrioperculatus



LONGNOSE EMPEROR (Lililok, Atigh)


Lethrinus olivaceus



AMBON EMPEROR (Mafuti, Loot)

Lethrinus amboinensis

Jacks (Tarakitu, Etam)



BLACK JACK (Tarakiton attelong, Órong)

Caranx lugubris

YELLOWSPOT JACK (Tarakitu, Urupigh)

Carangoides orthogrammus



BLUEFIN TREVALLY (Tarakitu, Langú) Caranx melampygus




AMBERJACK (Tarakiton tadong, **Bwehya**)

Seriola dumerili

DOLPHINS

(70) Bottle-nose dolphin Round-shaped body when compared with other similarly shaped dolphins.







(68) Risso's dolphin Distinct melon-shaped forehead; no beak; mature animals often scarred over much of their backs.



WHALES



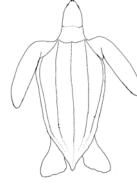


(66) Humpback whale

Long flippers (about 1/3 of body length).


TURTLES

(54) Leatherback (softshell)




Black leathery shell with distinct ridges along the back; often has white spots on flippers and underside; largest sea turtle (4-6 ft).

(53) Green turtle



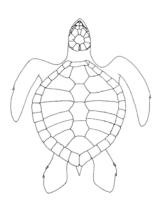
Dark brown to olive with lighter stripes and spots; head small in comparison to body size; blunt beak; only sea turtle with serrated jaw.

(60) Loggerhead turtle




Reddish-brown shell and flippers; head large in relation to body.

(59) Olive ridley turtle



Slate gray to olive brown; width of shell usually equal to or greater than length.

(64) Hawksbill turtle



Elongated shell often with overlapping scales; usually dark brown with yellow streaks and spots ("tortoise-shell"); head relatively small with long neck; long and narrow hawk-like beak.

NMFS Pacific Islands Region – Western Pacific (Mariana Islands) DAILY BOTTOMFISH FISHING LOG

VESSEL NAME					PERMIT NUMBER							
		(mm/dy/yr):// Port of departure: y/yr):/_ / Port of landing:										
BOTTOMFISH OPERATIONS INFORMATION Observer on Board: [] Fishing Date// Num. of Lines Num. of Hooks/Line Fishing area/bank												
Fishing Location:	°	_' N/S	(circle	one) Lati	tude;°	' E/W(circ	le one) L	ongitude	Э			
Hours Fished:(24 hr. clock) End Time::(24 hr. clock)												
Anchor/Drift (circle one) Fishing Depth Range (fathom)												
Wind Speed (knots)/Direction/ Wave Height(feet) Current Speed(knots)/Direction/ Bait Types Chum used (circle one) Yes/No												
INFORMATION ON OTHER FISHING METHODS USED												
(Enter catch data into the "CATCH FROM OTHER METHODS USED")												
Date of Fishing:/ Other gear type (specify: troll etc.): Number of lines:												
Fishing area/bank Location:°' N/S(circle one) Lat.;°' E/W(circle one) Long							Long.					
Hours fished: BEGIN Time:: (24 hr. clock) END Time:: (24 hr. clock)												
BOTTOMFISH SPECIES CATCH					BOTTOMFISH SPECIES CATCH cont.							
SNAPPERS		Mirros	Num.	Num.			Num.	Num.	Num.			
(Buninas, Moos):	Pounds Kept	Kept		Rel. alive	Other species:	Pounds Kept	Kept	Rel. dead	Rel. alive			
Onaga					Dogtooth (<i>white</i>) Tuna							
Ehu					Rainbow Runner							
Lehi	ļ				Other (specify)							
Opakapaka					Other (specify)							
Yelloweye Opakapaka					JACKS (Tarakitu, Etam):							
Kalekale					Black Jack							
Yellowtail Kalekale					Yellowspot Jack							
Gindai					White Jack (<i>Tarakitu</i>)							
Blueline Gindai					Bluefin Trevally							
Uku (Gogunafon, Aiwe)					Amberjack							
Ta'ape (<i>Funai, Sas</i>)					Other (specify)							
Red Snapper (<i>Tagafi</i>)					SHARKS (Halu'u, Pááw):							
OTHER (specify)					(specify)							
OTHER (specify)					(specify)							
GROUPERS (Gadao, Ali): CATCH FROM OTHER METHODS US							SUSE	D				
Lyretail Grouper					MISC SPECIES Pounds Num. R		Nu Rele	Num. Released				
(Bueli, Bwele)					MISC. SPECIES	Kept	Kept	Dead	Alive			
Blacktip Grouper					(specify)							
8 Banded Grouper					(specify)							
Tomato Grouper					(specify)							
Flagtail Grouper					PROTECTED SPECIES							
OTHER (specify)					MARINE MAMMALS:	Uninjured	Injured	d D	ead			
EMPERORS (M	afuti, Li	ililok, l	Veyó	w):	(specify)							
Redgill (Mafuti)					TURTLES							
Longnosed (Lililok)					(specify)							
Ambon Emperor					SEA BIRDS							
OTHER (specify)					(specify)							
Cortify that the above in	formatic	n is som	nnloto	and true	to the best of my knowle	odue.						
I certify that the above information is complete and true to the best of my knowledge:												
/ESSEL CAPTAIN/OPERATOR: Print name:												
		5	Signatu	re:		Date	e:					