


# The Future of the Chesapeake Bay

Your opinions are needed to inform policy decisions that affect water quality. Please return your completed survey in the postage-paid envelope provided.

# Thank you for your help!



The Clean Water Act authorizes collection of this information. All responses will be kept confidential to the extent permitted by law. Response to this survey is voluntary and no action will be taken against you if you choose not to take part. The public reporting burden for this form is estimated to average 18 minutes per response. Send comments regarding the burden estimate or any other aspect of this form to the Director, Collection Strategies Division, U.S. Environmental Protection Agency (2822T), 1200 Pennsylvania Ave., NW, Washington, D.C. 20460. Include the OMB control number in any correspondence. Do not send the survey materials to this address.

### The Chesapeake Bay Watershed

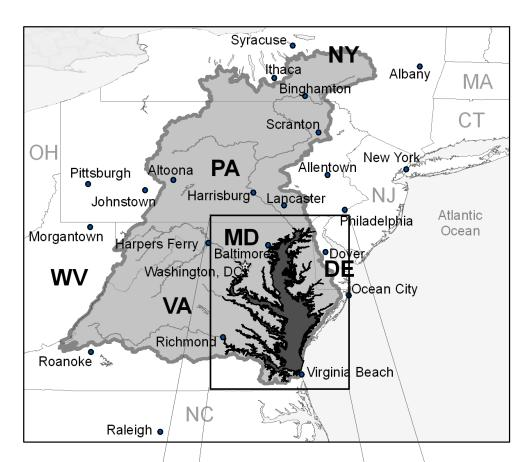
This survey asks you about two types of water bodies in the Chesapeake Bay Watershed — the Chesapeake Bay itself and Lakes in the Watershed. Each has different characteristics and potential water quality concerns.

# The Watershed

Is shaded in light grey on this map.

It includes about 4,200 freshwater **lakes**.

Water draining from lands in the Watershed enters rivers and streams and eventually the Chesapeake Bay.



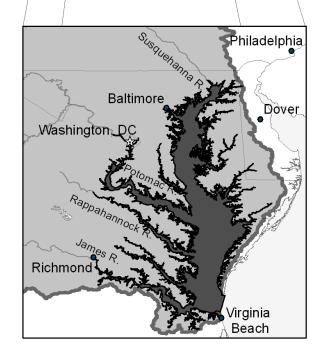
#### **The Chesapeake Bay**

Is an estuary where freshwater mixes with saltwater from the ocean. It is the largest estuary in North America and the third largest in the world.

As shown in dark grey on this map, the Bay includes portions of the 50 rivers that flow into it, for example:

- The James River up to Richmond, VA
- The Potomac River up to Washington, DC

**Please use this definition** of the Chesapeake Bay when answering questions on this survey.



1.	Before receiving this	s survey, had	you heard of t	he Chesapeak	ce Bay?		
	☐ Yes	□ No	☐ Don't kr	now			
2.	On average, how of	<u>-</u>	_	y water bodies	s?		
		Never	Less than once a month	More than once a month	Don't Know		
	Chesapeake Bay:						
	Watershed Lakes:						
3.	In the last <u>five years</u>		<del>-</del>				
	(including swimmin (Please check <u>ONLY O</u>			ng nature) at	tne		
					_		
	Chesapeake Bay:	☐ Yes		No	☐ Don't know		
	Watershed Lakes:	☐ Yes		No	☐ Don't know		
<u>D</u>	id you know?						
af	ollutants in the Chesape fect aquatic habitat and ediment.	<del>-</del>	=				
•	<b>Nutrients</b> are essention that deprives fish of oxfertilizers, livestock materials	xygen and plan	ts of sunlight. S	ources of nutrie	_		
• <b>Sediment</b> is loose soil that settles to the bottom of water bodies. Too much sediment makes the water murky and harms aquatic plants and fish. Paved surfaces and some farming practices increase soil erosion, causing too much sediment to enter the Chesapeake Bay and Watershed Lakes.							
4.	Before taking this su		ou aware that	too much nuti	rients or sedimen		
	☐ Yes		□ Don't kr	now			

#### **Conditions in the Chesapeake Bay**

Nutrient and sediment pollution affects environmental outcomes in the Chesapeake Bay. These conditions have been consistently measured by scientists since the early 1990's.

Bay Water Clarity— measures how far one can see into the water

• Average visibility was about 4.5 to 6 feet in the early 1990's and is about 3 feet today.

**Striped Bass (or Rockfish)**— the most popular fish for recreational fishing in the Bay

• After historic lows, the population was about 6 million fish in 1990 and is about 24 million today.

Blue Crab— symbol of the Chesapeake Bay and a popular shellfish for recreational fishing

• The adult population was between 100 to 200 million in the early 1990's and has been about 250 million in recent years.

**Oysters** — "filter feeders" that clean Bay waters, their shells also form reefs that provide habitat for other aquatic life

• Historically much larger, the population was only about 3,300 tons by 1990 and remains at this low level today.

State and local governments currently have pollution reduction programs in place to limit nutrients and sediment flowing into the Chesapeake Bay.

These programs will keep future conditions about the same as they are today.

Based on measurements by scientists studying the Chesapeake Bay, this table shows both the **conditions today and predicted conditions in 2025 under current programs**.

	Conditions Today	Conditions in 2025 under current programs*		
Bay Water Clarity	<b>3</b> feet	<b>3</b> feet		
Average visibility		(no change)		
Striped Bass	24 million fish	24 million fish		
Adult Population		(no change)		
Blue Crab	250 million crabs	250 million crabs		
Adult Population		(no change)		
Oysters	<b>3,300</b> tons	<b>3,300</b> tons		
Population		(no change)		

<sup>\*</sup>Predictions for the year 2025 are based on monitoring data, the Chesapeake Bay Water Quality Models, and the Chesapeake Bay Fisheries Ecosystem Model developed by the EPA and state and federal partners.

#### **Conditions in the Watershed Lakes**

Nutrient pollution in lakes leads to excess algae growth which changes the appearance of the water and the types of fish that live in it. Watershed Lakes fall into one of these categories:

#### Watershed Lakes with <u>low</u> algae

- Have clear blue or brown water with 3 to 6 feet of visibility
- Conditions favor game fish like bass and trout

#### Watershed Lakes with high algae

- Have green water with 2 feet of visibility or less
- Conditions favor bottom-feeding fish like carp and catfish
- Can have an unpleasant odor on warm days

Pollution reduction programs already in place to limit nutrients and sediment flowing into the Chesapeake Bay also help keep algae levels low in Watershed Lakes.

Under pollution reduction programs already in place, the number of lakes with low algae levels is <u>not</u> expected to change.

The table below shows the number of Watershed Lakes that have **low algae levels today** and the predicted number in 2025 under current programs.

	Number Today	Number in 2025 under current programs*
Watershed Lakes with low algae levels	<b>2,900</b> lakes out of 4,200 total	<b>2,900</b> lakes out of 4,200 total (no change)

<sup>\*</sup>Predictions for the year 2025 are based on measures developed by the EPA using the SPARROW Water Quality Model.

5.	5. If you were taking a recreational trip to a lake, which would your prefer?							
	$\square$ I would prefer to visit a lake with <u>low algae levels</u> and clearer water.							
	$\square$ I would prefer to visit a lake with <u>high algae levels</u> and greener water.							
	$\square$ I don't have a preference, either type of lake would be fine.							
	□ I don't know							

# Additional Pollution Reduction Programs for the Chesapeake Bay Watershed

Additional pollution programs being considered by federal and state agencies would further limit nutrients and sediment in the Chesapeake Bay Watershed.

These programs would be phased in over time and would be fully implemented by the year 2025. Environmental conditions would begin to improve shortly after the new programs are implemented and reach long term levels by 2025. There is always some uncertainty in predicting future environmental conditions, but the outcomes shown in this survey are based on the best scientific predictions available.

Examples of programs include changing the way farmers dispose of livestock manure and farm land to reduce runoff, paving fewer surfaces to slow stormwater runoff, and changing equipment at wastewater treatment facilities to reduce spills and pollution releases.

#### What additional programs would do:

• Improve some of the conditions in the Chesapeake Bay and Watershed Lakes. The specific types of improvements will depend on the design of the program.

#### For example:

- A pollution reduction program close to the Bay would improve water quality in the Chesapeake Bay itself, but would *not* have much affect on the Watershed Lakes.
- A program restoring oyster reefs would increase the number of oysters, but would have a smaller effect on crab populations compared to programs focused on reducing nutrients and sediment.

#### What additional programs would not do:

- Affect lakes outside of the Watershed
- Affect river and stream conditions in a noticeable way because the water is constantly moving
- Affect any other parts of the environment such as forests, plants, birds, and wildlife
- Have a noticeable effect on the quality or price of the seafood you buy

## **Paying for Additional Pollution Reduction Programs**

Additional pollution reduction programs would result in higher costs for your household.

Some of the basic things people spend money on would become more expensive.

For example:

- Higher water bills or increased maintenance costs for home septic systems in the Watershed. For renters, rent or utility bills would increase.
- Higher prices for some agricultural products and other goods <u>for households both inside</u> <u>and outside the Watershed</u>, <u>including the area where you live</u>. This is because of higher costs for businesses inside the Watershed.

Any additional pollution reduction program, if implemented, would <u>permanently</u> increase the <u>cost of living for your household</u> beginning at the start of next year.

Paying the costs means you would have less money to spend on other things such as food, clothes, going on trips, education, and even towards resolving other environmental problems you care about.

6. Does your household currently pay any environmentally-related taxes or fees as part of your water, electric or other utility bills?					
☐ Yes	□ No	□Don't know			

## **Deciding Future Actions**

Imagine that you were given the opportunity to vote on additional pollution reduction programs. State and federal policy makers will use your votes and those from others to choose the best program to improve water quality.

#### **Important instructions**

In the questions that follow, we ask your opinion about programs that have different impacts on the Chesapeake Bay and Watershed Lakes. These programs will cost your household different amounts.

You will be asked three questions. In each question you will vote for the option you like best from three different alternatives:

- OPTION A keeps all current actions but does not add new programs
- OPTION B and OPTION C include additional programs to reduce pollution

Choosing OPTION A in each question would result in no new pollution reductions or costs to your household.

OPTION B and OPTION C are different in each question, with different environmental outcomes and costs to your household.

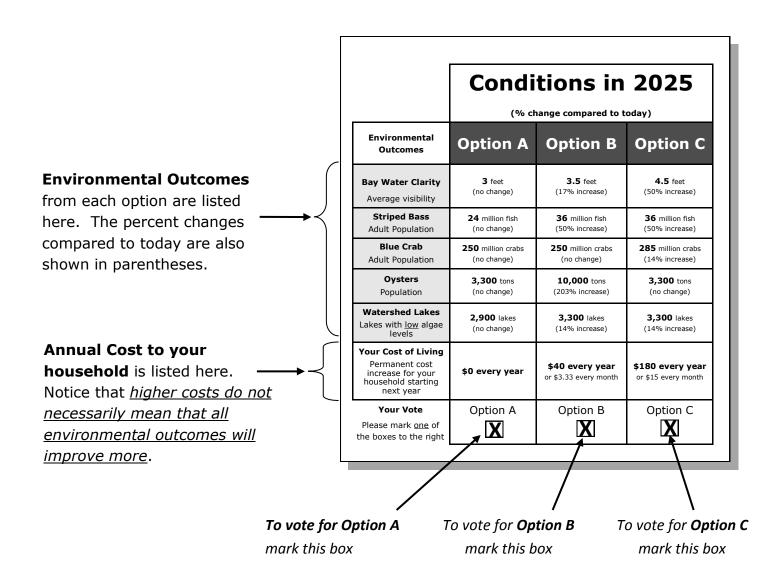
An Example Question is on the next page to show you what the questions will look like.

Other households are also being surveyed, so please only think of the costs to your own household when deciding which program you would prefer.

Similar studies have shown that people sometimes respond differently in a survey than they would in real life, often saying they would pay more than they really would. **When voting we urge you to respond as though costs to your household would really go up if the program were implemented.** 

### **An Example Question**

In each question, you will be asked to vote on three options. (<u>Mark one box</u> at the bottom of each question to indicate which option you prefer.)



## When you vote on the next questions, please remember...

- There will be three sets of voting questions. Consider each question separately. Imagine that the options in that question are the only ones available to choose from.
- Options in different questions should not be compared to each other.
- Do not add up effects or costs across different questions.
- The environmental outcomes in each question are based on the best scientific predictions available. Please vote as if these outcomes would actually occur in the year 2025.

**7. Please vote for one of the three options below.** (<u>Mark one box</u> at the bottom to indicate which option you would prefer.)

## **Conditions in 2025**

(% change compared to today)

Environmental Outcomes	Option A	Option B	Option C
Bay Water Clarity Average visibility	<b>3</b> feet (no change)	<b>4.5</b> feet (50% increase)	<b>3.5</b> feet (17% increase)
<b>Striped Bass</b> Adult Population	<b>24</b> million fish (no change)	<b>24</b> million fish (no change)	<b>30</b> million fish (25% increase)
Blue Crab Adult Population	<b>250</b> million crabs (no change)	<b>250</b> million crabs (no change)	<b>250</b> million crabs (no change)
<b>Oysters</b> Population	<b>3,300</b> tons (no change)	<b>5,500</b> tons (67% increase)	<b>5,500</b> tons (67% increase)
Watershed Lakes Lakes with low algae levels	<b>2,900</b> lakes (no change)	<b>2,900</b> lakes (no change)	<b>2,900</b> lakes (no change)
Your Cost of Living  Permanent cost increase for your household starting next year	\$0 every year	<b>\$500 every year</b> or \$41.67 every month	<b>\$250 every year</b> or \$20.83 every month
Your Vote Please mark one of the boxes to the right	Option A	Option B	Option C

**8. Please vote for one of the three options below.** (<u>Mark one box</u> at the bottom to indicate which option you would prefer.)

# **Conditions in 2025**

(% change compared to today)

	( // change compared to could,				
Environmental Outcomes	Option A	Option B	Option C		
Bay Water Clarity Average visibility	<b>3</b> feet (no change)	<b>3.5</b> feet (17% increase)	<b>4.5</b> feet (50% increase)		
<b>Striped Bass</b> Adult Population	<b>24</b> million fish (no change)	<b>36</b> million fish (50% increase)	<b>36</b> million fish (50% increase)		
<b>Blue Crab</b> Adult Population	<b>250</b> million crabs (no change)	<b>250</b> million crabs (no change)	<b>285</b> million crabs (14% increase)		
<b>Oysters</b> Population	<b>3,300</b> tons (no change)	<b>10,000</b> tons (203% increase)	<b>3,300</b> tons (no change)		
Watershed Lakes Lakes with low algae levels	<b>2,900</b> lakes (no change)	<b>3,300</b> lakes (14% increase)	<b>3,300</b> lakes (14% increase)		
Your Cost of Living Permanent cost increase for your household starting next year	some starting some series of the starting series of the sta		<b>\$180 every year</b> or \$15 every month		
Your Vote Please mark <u>one</u> of the boxes to the right	Option A	Option B	Option C		

**9. Please vote for one of the three options below.** (<u>Mark one box</u> at the bottom to indicate which option you would prefer.)

# **Conditions in 2025**

(% change compared to today)

Environmental Outcomes	Option A	Option B	Option C	
Bay Water Clarity Average visibility	<b>3</b> feet (no change)	<b>3.5</b> feet (17% increase)	<b>3</b> feet (no change)	
<b>Striped Bass</b> Adult Population			<b>24</b> million fish (no change)	
Blue Crab Adult Population	<b>250</b> million crabs (no change)	<b>328</b> million crabs (31% increase)	<b>285</b> million crabs (14% increase)	
<b>Oysters</b> Population	<b>3,300</b> tons (no change)	<b>5,500</b> tons (67% increase)	<b>10,000</b> tons (203% increase)	
Watershed Lakes Lakes with low algae levels	<b>2,900</b> lakes (no change)	<b>3,300</b> lakes (14% increase)	<b>3,850</b> lakes (33% increase)	
Your Cost of Living  Permanent cost increase for your household starting next year	\$0 every year \$180 every year or \$15 every month		<b>\$40 every year</b> or \$3.33 every month	
Your Vote Please mark <u>one</u> of the boxes to the right	Option A	Option B	Option C	

# Thinking about how you just voted...

## 10. Please rate how much you agree or disagree with the following statements.

(Please circle one number for each statement.)

(Fredse effere one marriser for each statement)						
	Strong Disagr	-		S	trongly Agree	Don't Know
I voted as if my household would actually face the costs shown in the questions.	1	2	3	4	5	DK
I voted as if the programs would actually achieve the results shown by 2025.	1	2	3	4	5	DK
If new programs were implemented, I would expect to see some environmental improvements before 2025.	1	2	3	4	5	DK
I would vote differently if the programs took longer to achieve the results shown.	1	2	3	4	5	DK
It is important to improve waters in the Chesapeake Bay Watershed, no matter how high the costs.	1	2	3	4	5	DK
I am against any more regulations and government spending.	1	2	3	4	5	DK
My household should not have to pay any amount to improve Bay Waters and Watershed Lakes.	1	2	3	4	5	DK
It is difficult for me to find time to take surveys.	1	2	3	4	5	DK

# **11.** How much do you agree or disagree that the following <u>affected your vote</u>? (Please circle <u>one number for each statement.</u>)

	Strong Disagr	-		St	rongly Agree	Don't Know
Changes in the quality or price of seafood	1	2	3	4	5	DK
Impacts on the economy and jobs	1	2	3	4	5	DK
Improving the environment for others	1	2	3	4	5	DK
Water quality improvements to lakes <i>outside</i> the Chesapeake Bay Watershed	1	2	3	4	5	DK
Preserving the environment for future generations	1	2	3	4	5	DK
Trips I may take to the Chesapeake Bay or Watershed Lakes in the future	1	2	3	4	5	DK

12.	2. In the last 12 months, how many times did you visit an outdoor recreation site on the Chesapeake Bay? (Please circle one number.)							
	0	1	2	3	4	If more than 4, write in number of trips:	Don't Know	
3.	_					esapeake Bay in the la as much information as y	-	
	13a. Nan	ne of site						
	13b. How	long did	it take yo	ı to drive	there from	n your home?		
		hours	and	_ minutes				
	13c. Wha	t state is	it in?					
	13d. Wha	at is the n	earest tow	n?				
		at did you <i>visits)</i>	do on you	ır visit(s)	to that sit	e? (Check all the activiti	es you did on	
		ishing an	d/or crabb	oing	1	☐ Swimming		
		Boating, c	anoeing o	r kayaking	<b>j</b> [	☐ Camping		
		Hunting			[	☐ Hiking		
		3ird watch	ing or wild	dlife viewi	ng [	☐ Other	_	
l <b>4.</b>				<del>-</del>		you visit a lake, strea	m, or river in	
	the Che	зареаке	Day Wat	ersneu:	(Flease C	rcie one namber.)		
	0	1	2	3	4	If more than 4, write in number of trips:	Don't Know	
15.	a device	e that cos	st \$200 a	nd would	d reduce	e their utility bills. If y your household electri ou purchase the devic	icity bill by <u>\$2</u>	
	☐ Yes		□ No		□ Dor	n't know		

## Questions about you and your household

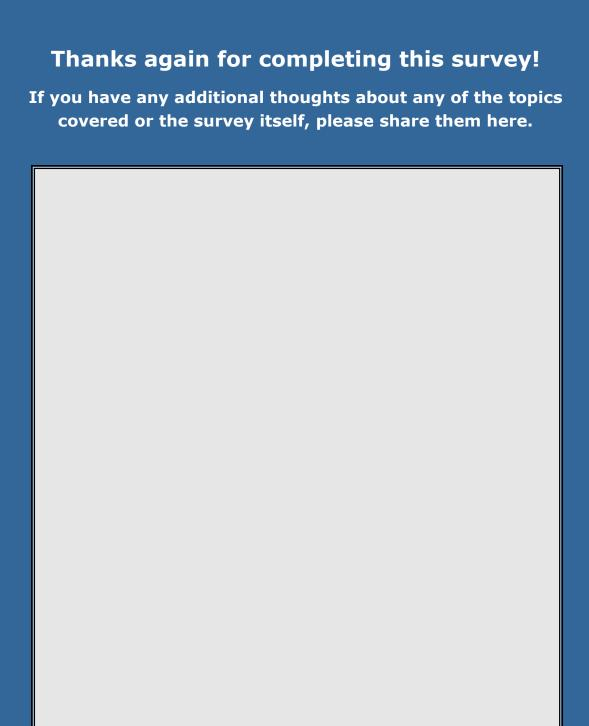
Finally, we would like to ask a few questions about you and your household. Your answers will not be saved or stored in a way that can be associated with your name or address. You will not be contacted about your responses or this survey.

16. W	hat is your sex?	□Male	□Female	
17. W	hat is your age?	years old		
18. H	ow many children unde	r age 18 are	e living in your home?	children
19 Ha	ave vou or any member	of your fam	nily ever worked in any of	the
	following industries or	jobs?	my ever worked in any or	
	]Agriculture		☐Tour guide for fishing	
	Commercial fishing		☐ Environmental non-profit of	group
	lNo one in my family ever	worked in th	ese industries	
	n 2012, what was your t earners in your househo		k household income, includ	ding all
	]Under \$25,000	□\$10	0,000-\$149,999	
	]\$25,000-\$49,999	□\$15	0,000-\$199,999	
	]\$50,000-\$74,999	□\$20	0,000 or more	
	]\$75,000-\$99,999			
21. Ar	re you of Hispanic, Latir	no, or Spani	sh origin? □ Yes □	No
	hat is your race? (Selec	•	_	
	American Indian or Alasl		☐ Asian	
	Black or African America	n	☐ White	
	] Native Hawaiian or Othe	Pacific Islan	der	
23. W	hat is the highest degre	ee or level o	of school you have complet	ted?
	_		h school diploma or GED	
	] High school diploma, GE	D, or other h	igh school completion	
	Some college credit, no	degree		
	] Associate's Degree (for e	example: AA,	AS)	
	Bachelor's Degree (for e	example: BA,	BS)	
	Master's degree, profess (for example: MA, I			

#### Thank you very much for your help.

Please mail this completed survey back to us in the postage-paid return envelope provided.





If you have any questions please call 617-520-3524 or email ryan\_stapler@abtassoc.com.