O.M.B Number: 0648-0214 Expires: 08/31/2018



PACIFIC ISLANDS PELAGIC FISHERIES LONGLINE FISHING LOGBOOK AMERICAN SAMOA



NAME OF VESSEL	
PERMIT NUMBER	

TO

Privacy Act Statement

Authority: The collection of this information is authorized under the Magnuson-Stevens Fishery Conservation and Management Act, 16 U.S.C 1801 et seq.

Purpose: The Magnuson-Stevens Act requires that conservation and management measures must prevent over fishing while achieving, on a continuing basis, the optimum yield from each fishery. Vessel logbooks are essential tools in the management of fishery resources. Section 303(a)(5) of the Magnuson-Stevens Act specifically identifies the kinds of data to be collected for fishery management plans (FMPs).

Routine Uses: The Department will use this information for effective fishery management. Disclosure of this information is permitted under the Privacy Act of 1974 (5 U.S.C. Section 552a), to be shared within NMFS offices, in order to coordinate monitoring and management of sustainability of fisheries and protected resources, as well as with the applicable State or Regional Marine Fisheries Commissions and International Organizations. Disclosure of this information is also subject to all of the published routine uses as identified in the COMMERCE/NOAA-6, Fishermen's Statistical Data.

Disclosure: Submission is mandatory for those persons falling under the requirements of 50 CFR 665.14. If the information is not provided, permit status may be affected.

Paperwork Reduction Act Information

Public reporting burden for this collection is estimated to vary from 5 minutes to 2 hours per response, with an average of about 35 minutes, including the time for reviewing instructions, searching existing data sources, gathering and maintaining the data needed, and completing and reviewing the collection of information. Send comments regarding this burden estimate or any other aspect of this collection of information, including suggestions for reducing this burden, to Regional Administrator, Pacific Islands Regional Office, National Marine Fisheries Service, 1845 Wasp Blvd., Bldg. 176, Honolulu, Hawaii 96818.

This information is being collected to ensure accurate and timely records about the fishing activity of persons licensed to participate in fisheries under Federal regulations in the Pacific Islands Region. This will enable the National Marine Fisheries Service and the Western Pacific Fishery Management Council to (a) determine how those persons would be affected by changes in management; (b) ensure that they are informed about prospective changes in fishery regulations and the analysis of estimated impacts; and (c) determine whether the objectives of the fishery program are being achieved by monitoring the fishery and evaluating the impacts on stocks and the fishery participants and related businesses. Responses to the collection are required to obtain the benefit of a license for the fishery involved (ref. 50 CFR 665.13 and 665.14). Data provided concerning the activities and business of the respondents are handled as confidential under the Magnuson-Stevens Fishery Conservation and Management Act (Sec. 402(b)). Notwithstanding any other provision of the law, no person is required to respond to, nor shall any person be subject to a penalty for failure to comply with a collection of information subject to the requirements of the Paperwork Reduction Act, unless that collection of information displays a currently valid OMB Control Number.

Vessel Reporting Requirements

The operator of any fishing vessel operating under a Federal Pacific Islands Region longline permit must maintain onboard the vessel an accurate and complete record of catch, effort, and other data on report forms provided by the Regional Administrator, and must record the information on the forms within 24 hours after the completion of each fishing day. Each form must be signed and dated by the fishing vessel operator. The original logbook form must be submitted to the National Marine Fisheries Service within 72 hours of each landing of management unit species. (ref. 50 CFR 665.14)

Submit completed logs to: NOAA Inouye Regional Center Attn: NMFS/PIFSC/Fishery Monitoring Branch 1845 Wasp Boulevard, Building 176 Honolulu, Hawaii 96818

For additional logbooks call: (684) 633-4456

AMERICAN SAMOA LONGLINE FISHING LOG					No.			
VESSEL	T NUMBER		NMFS USE ONLY					
Date of Departure from Port:/ Por			rt:		ACT in town an			
Date of Return to Port:/ Por			rt:		0.00			
SET INFORMATION								
DATE OF SET://			pecies: []Tuna []Swo					
Number of Hooks Set Hooks per Float (minimum)		_						
BEGIN SET Time::_			°' N/S Latitude;			E/W Longitu	ıde	
END SET Time: Position: ' N/S Latitude; ' E/W Longitude								
HAUL INFORMATION								
DATE OF HAUL:/								
BEGIN HAUL Time::_			°' N/S Latitude;					
END HAUL Time::_ Number of Hooks Lost:		sition:	_°' N/S Latitude; _			E/W Longi	tuae	
PELAGIC SE			PROT	FCT	TED SPECIE	8		
TELAGIC SI	NUMBER OF FISH		TROI		TED SPECIES NUMBER RELEASED			
	Kept	Released			Uninjured	Injured	Dead	
TUNAS:			SEALS:					
Albacore (apakoa) 15			Monk Seal	51				
Bigeye tuna (to'uo) 16			Sea Lions	72				
Yellowfin tuna (asiasi) 17			Other Seals	62				
Skipjack tuna (atu) 22			DOLPHINS: (mumua)					
			Bottlenose	70				
BILLFISH:			Spinner	71				
Blue marlin (sa'ula) 1			Other dolphins	50				
Striped marlin (nairagi) 2			WHALES:					
Sailfish 4			Humpback (tafola)	66				
Spearfish (sa'ula gutu puu) 5			False Killer	52				
Swordfish (sa'ula lele) 6			Other whales	58				
Other marlin (specify): 32			TURTLES:					
OTHER PELAGICS:			Green (laumei meamata)	53				
Mahimahi (masimasi) 11			Leatherback (tuaosi)	54				
Moonfish (<i>koko</i>) 12			Loggerhead (ululaau)	60				
Wahoo (pa'ala) 13			Olive ridley (tuaoso)	59				
Oilfish (palu talatala) 20			Hawksbill (laumei faiuga)					
Pomfret (manifi moana) 21			Unidentified hardshell	65				
Other pelagics (specify): 14			BIRDS:					
SHARKS: (malie)			Black-foot Albatross	73				
Blue shark 7			Laysan Albatross	74				
(Short-tailed Albatross Other birds (specify):	75				
Thresher shark 9 Oceanic white-tip shark			Other birds (specify):	63				
(apoapo, tonifa) 24			SHARKS:					
Silky shark 25			Scalloped hammerhead (mataitaliga)	77				
Other Shark (specify): 10			(5-7)					
I certify that the above informatio	n is complete :	and true to the	hest of my knowledge:	1				
VESSEL CAPTAIN/OPERA	•							

Signature: ______ Date: _____

CML: _____

INSTRUCTIONS FOR PACIFIC ISLANDS LONGLINE FISHING LOGBOOK - AMERICAN SAMOA

ATTENTION: Each individual set requires a separate logsheet to be filled out.

VESSEL: Enter name of vessel.

Enter Federal longline fishing permit number (vessel's Official Number) **PERMIT NO.:**

DATE OF DEPARTURE

Enter date vessel left port. **FROM PORT:**

> **PORT:** Enter port of departure.

DATE OF RETURN

Enter date vessel returned to port. **TO PORT:**

PORT: Enter port of return.

Check (✓) if gear is set from side of vessel. SIDE SET:

OBSERVER ON BOARD: Check (✓) if observer on board.

> Enter date (month/day/year) when the longline set began. **DATE OF SET:**

Check (\checkmark) which primary species the vessel captain was targeting with the set. **TARGET SPECIES:**

NO. of HOOKS SET: Enter total number of hooks set along the entire longline.

LENGTH OF

Enter length of the mainline set in nautical miles. **MAINLINE SET:**

BAIT TYPE: Enter type of bait used.

NO. HOOKS/FLOAT: Enter the minimum and maximum number of hooks used between two floats.

Enter total number of light sticks used along the longline in the set. **NO. LIGHT STICKS:**

Enter time (using 24 hour clock - Local Time) when setting operation began. **BEGIN SET - Time:**

> Enter latitude and longitude at the beginning of the longline set. Use degree $^{\circ}$ and minute '; circle N for north and S for south latitude; W for west and E for east longitude, as appropriate. Position:

END SET - Time: Enter time (using 24 hour clock - Local Time) when setting of the longline gear was completed.

Enter latitude and longitude at the end of the setting operation. Use degree o and minute ; circle N Position:

for north and S for south latitude; W for west and E for east longitude, as appropriate.

DATE OF HAUL: Enter date (month/day/year) when vessel began to haul in the longline gear.

Enter time (using 24 hour clock - Local Time) when hauling of the longline gear began. **BEGIN HAUL - Time:**

> Enter latitude and longitude at the beginning of the hauling operation. Use degree $^{\circ}$ and minute '; circle N for north and S for south latitude; W for west and E for east longitude, as appropriate. Position:

Enter time (using 24 hour clock - Local Time) when all longline gear was back on board the vessel. **END HAUL - Time:**

Enter latitude and longitude at the end of the longline gear hauling operation. Use degree $^{\circ}$ and Position:

minute '; circle N for north and S for south latitude; W for west and E for east longitude, as

appropriate.

NUMBER OF

Enter number of hooks lost upon retrieval. **HOOKS LOST:**

Enter the numbers Kept and Released (not kept) for each pelagic species. Note: No tally column is **PELAGIC SPECIES:**

provided in this logsheet. Please enter only the numbers of fish Kept or Released (not kept).

Enter the numbers of protected species released uninjured, injured, or dead. PROTECTED SPECIES:

> Note: Some species, including the Indo West Pacific Scalloped Hammerhead shark, are listed under the Endangered Species Act (ESA) as distinct population segments that are similar in appearance to other sub-populations that are not ESA-listed. NMFS regulations at 50 CFR 665.14 require that you report all catch and effort. If you are unsure of the species identification, you should record your best judgment and explain any uncertainty in remarks on the back of the form.

VESSEL CAPTAIN/

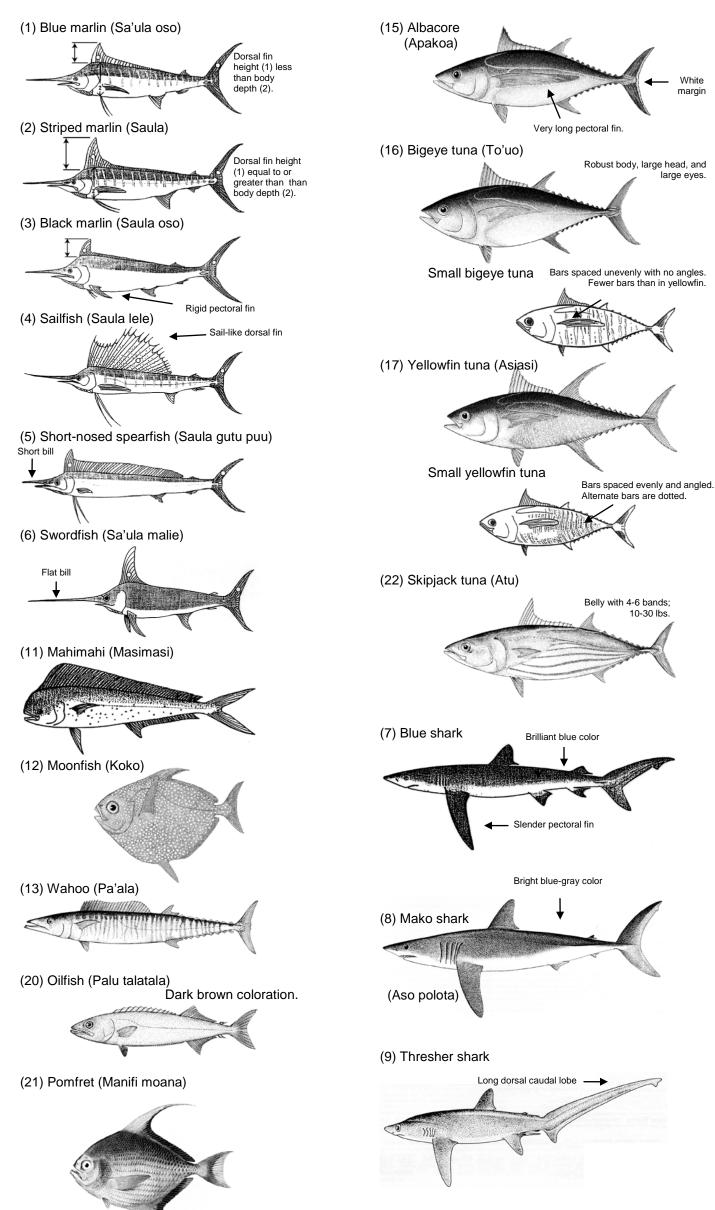
Print name and enter signature of the captain/operator. **OPERATOR:**

> CML: Enter Commercial Marine License.


Enter date (month/day/year) when the logsheet was completed and signed by the vessel DATE:


captain/operator.

WESTERN PACIFIC PELAGIC MANAGEMENT UNIT SPECIES - AMERICAN SAMOA




PACIFIC ISLANDS PROTECTED SPECIES - AMERICAN SAMOA





(76) Rough-toothed dolphin "Steno"; no distinct break between the forehead and beak.



scarred over much of their backs.



WHALES
(67) Pilot whale

Large black dolphin; rounded bulbous head ("pot head").

(52) False killer whale

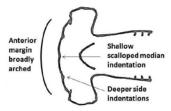
Large black dolphin; head is bullet-shaped.

(66) Humpback whale (Tafola)

Long flippers (about 1/3 of body length).

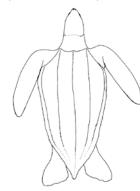


SHARKS (77) Scalloped Hammerhead Shark (mataitaliga)




TURTLES

(54) Leatherback (softshell) (Tuaosi)




Black leathery shell with distinct ridges along the back; often has white spots on flippers and underside; largest sea turtle (4-6 ft).

(53) Green turtle (Laumei meamata)



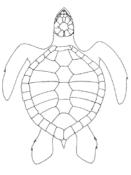
Dark brown to olive with lighter stripes and spots; head small in comparison to body size; blunt beak; only sea turtle with serrated jaw.

(60) Loggerhead turtle (Ululaau)




Reddish-brown shell and flippers; head large in relation to body.

(59) Olive ridley turtle (Tuaoso)



Slate gray to olive brown; width of shell usually equal to or greater than length.

(64) Hawksbill turtle (Laumei faiuga)



Elongated shell often with overlapping scales; usually dark brown with yellow streaks and spots ("tortoise-shell"); head relatively small with long neck; long and narrow hawk-like beak.

(51) Monk seal

Light brown to silver gray in coloration; 3 - 8 ft in length; 150 - 600 lbs.

